Miami River Commission Public Meeting Minutes May 2, 2022

The Miami River Commission's (MRC) public meeting convened at noon, May 2, 2022, in the Downtown Main Library Auditorium, 101 W Flagler. Sign in sheets are attached.

Miami River Commission (MRC) Policy Committee Members and/or Designees attending:

Horacio Stuart Aguirre, Chairman, Appointed by the Governor

Jim Murley, Vice Chairman, designee for County Mayor Danielle Levine Cava

Nancy Jackson, designee for County Commissioner Eileen Higgins

Patty Harris, designee for Governor

Neal Schafers, Designee for Downtown Development Authority

Bruce Brown, Miami River Marine Group

Mike Simpson, designee for Sallye Jude

Tom Kimen, designee for Neighborhood Representative appointed by City of Miami

Megan Kelly, designee for Mayor Francis Suarez

Phil Everingham, designee for Miami Marine Council

Alvaro Coradin, designee for Sara Babun

Sandy O-Neil, designee for Greater Miami Chamber of Commerce

MRC Staff:

Brett Bibeau, Managing Director

I) Chair's Report

The Miami River Commission unanimously adopted their April 4 public meeting minutes, with corrections to the attendance list by removing Sandy O'Neil and inserting Megan Kelly.

MRC Chairman Aguirre provided the following report:

Chairman Aguirre welcomed Sara Babun's new designee Alvaro Coradin, Antillean Marine, whom is replacing Rosy Noguera.

The Miami River Commission has been actively assisting the efforts of the City, County, State, and private sector to clean up the Miami River District. In addition to the maintenance professionals the MRC pays daily to remove litter, invasive plant species, graffiti and provide landscaping and pressure washing services along the Miami River, the MRC thanks the volunteers from Hands on Miami, whom on February 20 picked up garbage along the public Riverwalk in Curtis Park, and on February 6 picked up garbage along the Miami River's shoreline in Sewell Park.

The MRC thanks the wonderful Hands on Miami Volunteers whom on April 30 picked up litter along the public Riverwalk in Curtis Park, and we thank Miami-Dade County's Baynanza volunteers whom on April 23 picked up garbage along the shoreline in Sewell Park.

I've been informed that at least 1 MRC board member has to leave today at 1 PM. Therefore, that allows agenda item II which is the continuation and finalization of last month's long discussion regarding Marine Patrol until 12:30, when we will need to start agenda item III, which is a real estate item requiring a vote with quorum. In order to have sufficient time in everyone's busy schedules to take up today's important agenda items, let's proceed with Agenda Item II.

II) Discussion Regarding Idle No Wake Speed Zone, Illegal Charters, and Noise Ordinance Related to Vessels

Chairman Aguirre stated continuing where we left off last month, in April the MRC submitted 30 letters from riverfront residents and businesses to the City Commission asking for increased funding for Marine Patrol.

We have distributed the approved SB606 which was thankfully sponsored by Senator Ileana Garcia and is helpful new legislation to assist with this important and difficult issue.

Chairman Aguirre thanked the City of Miami for submitting a FIND grant application for cost share funding to purchase a new additional vessel for the City of Miami Police Department's Marine Patrol.

LT Valdes, City of Miami Marine Patrol, and SGT Ravelo, Miami-Dade County Marine Patrol, made presentations.

Mike Simpson suggested cross referencing City of Miami issued Business Tax Receipts for charter vessels which should be under the same address as the passenger pickup and drop off location which is required to have a Martine Operating Permit issued by DERM.

The MRC adopted a unanimous resolution to join with Miami River residents and businesses in immediately respectfully recommending all Law Enforcement Agencies increase funding in their respective subsequent Fiscal Year '22 – '23 budgets for increased Marine Patrol Law on the Miami River and its tributaries.

III) Update Regarding 40 SW North River Drive

Mr. Ben Fernandez, Bercow, Radell, Fernandez, Larkin and Tapanes and Guillaume Vidallet, distributed and presented the attached plans, letter of intent, and Restrictive Voluntary Covenant for the public Riverwalk and "Working River Disclosure" at 40 SW North River Drive. They stated the proposal is consistent with the current zoning, land use, and the public Riverwalk will comply with the code requirements of Section 3.11, Appendix B, and the Baywalk Riverwalk Design Standards and Guidelines, including the proposed pool area.

- 3 -

MRC Urban Infill and Greenways Subcommittee Chairman Murley stated a week before the meeting everyone had been emailed links to the MRC's previous public meeting minutes and plans for this site on July 11, 2016 and January 9, 2017, along with the subcommittee's April 7, 2022 review of the new plans to finish the structure which now has new owners.

The applicants agreed to amend the presented draft Restrictive Voluntary Covenant, page 2, a., adding the following end to the last sentence, "while complying with pool safety codes as appropriate."

Mark Bailey asked about vessel dockage and the applicants stated they have submitted permit applications to numerous regulatory agencies for a new seawall with a Marine Operating Permit to allow for vessels to parallel park along the seawall.

The MRC adopted a resolution (11-1) recommending the City of Miami approve the proposed plans, letter of intent, and revised Restrictive Voluntary Covenant.

IV. New Business

Don Lutton and Chris Evans, City of Miami Parks Department, stated their Department is proposing a Memorandum of Understanding (MOU) with the non-profit, 501C3, Miami River Commission, which would provide \$150,000 per year to provide weekly debris pick-up and landscaping maintenance along the shorelines in the City's Riverfront Parks, along with coordination with the City of Miami Homeless Assistance, Police Department, and Park Rangers. The MRC thanked the City of Miami for their strong support of the Miami River.

The public meeting adjourned.

This instrument is prepared by:
Ben Fernandez
Bercow Radell Fernandez Larkin +Tapanes, PLLC
200 South Biscayne Boulevard, Suite 300
Miami, FL 33131

Reserved for Recording

DECLARATION OF RESTRICTIVE COVENANTS

KNOW ALL MEN BY THESE PRESENT that the undersigned Casa Neo's Partners, LLC, a Florida limited liability company ("Owner") hereby makes, declares and imposes on the land herein described, this Restrictive Covenant (the "Covenant") running with title to the land contained herein, which shall be binding on Owner, all heirs, grantees, successors and assigns, personal representatives, mortgagees, lessees, and against all persons claiming by, through or under them.

WHEREAS, Owner is the fee simple title holder to certain property located at 40 SW North River Drive, located in Miami, Florida, more particularly described in **Exhibit** "A" (the "**Property**") attached hereto and incorporated herein; and

WHEREAS the Owner seeks a Waiver application to permit the redevelopment of the Property with Residential, Commercial, Office, and other related uses at the Property (the "**Application**"); and

WHEREAS, the Owner voluntarily proffers this Covenant acknowledging and accepting the presence of the existing Working Waterfront 24-hour operations, as permitted, and providing for certain other improvements to the portion of the Property abutting the Miami River; and

NOW, THEREFORE, in consideration of the premises, agreements and covenants set forth hereinafter, and for other good and valuable consideration, the receipt and sufficiency of which are hereby acknowledged by Owner, Owner hereby agrees as follows:

- 1. <u>Recitals</u>. The foregoing recitals are true and correct and are incorporated herein as if repeated at length.
 - **2. Restrictions**. Owner covenants the following:

- a. The Owner shall construct a publicly accessible Riverwalk in accordance with the Miami River Greenway Action Plan and Miami 21 Code Waterfront Standards and as consistent with the Site Plan to allow outdoor seating requiring administrative approval by the City of Miami's Planning Department and the Office of Zoning. The minimum width of the publicly accessible Riverwalk's unobstructed circulation zone shall be eight (8) feet wide.
- b. The Owner shall comply with the applicable City of Miami Code noise regulations and will hire a professional sound engineer to design a system which minimizes unintended noise outside of the venue.
- Owner shall constitute a covenant running with the land and shall be recorded by Owner within ten (10) days of acceptance by the City of Miami ("City"), at Owner's expense, in the Public Records of Miami-Dade County, Florida, and same shall remain in full force and effect and be binding upon the undersigned Owner, and its heirs, successors, and assigns until such time as the Covenant is terminated, modified, or released. These restrictions during their lifetime shall be for the benefit of, and be a limitation upon, all present and future owners of the subject Property and for the public welfare.

The provisions of this instrument shall become effective upon their recordation in the Public Records of Miami-Dade County, Florida, and shall continue in effect for a period of thirty (30) years after the date of such recordation, after which time they shall be extended automatically for successive periods of ten (10) years each, unless this Covenant, pursuant to Section 2 and Section 4 herein, is released in writing by the following: (i) then owners of the Property AND (ii) the City's Directors of the Department of Planning and the Department of Zoning subject to the approval of the City Attorney as to legal form, or their respective designees or successors.

4. <u>Modification, Amendment, Release.</u> This Covenant may be modified, amended, or released as to the land herein described, or any portion thereof, by a written instrument executed by the then owner(s) of the fee simple title to the Property, or any portion thereof, provided that the same is reviewed by the Miami River Commission, Planning Director and Zoning Director for an advisory recommendation and approved by the City of Miami City Commission. Should this Declaration be so modified, amended, or released, the Directors of the Departments of Planning and

Zoning or the executive officer of a successor department, or their designees or successors, shall execute a written instrument effectuating and acknowledging such modification, amendment, or release, at the direction of the City Commission subject to the City Attorney, or successor or designee, as to legal form.

- official inspector of the City may have the right at any time during the normal working hours of the City's inspector to enter upon the Property for the purpose of investigating the use of the Property, and for determining whether the conditions of this Declaration and the requirements of the City's building and zoning regulations are being complied with. Enforcement shall be by action against any parties or person violating or attempting to violate any covenant contained herein. This enforcement provision shall be in addition to any other remedies available at law or in equity or both.
- **6.** <u>Election of Remedies</u>. All rights, remedies, and privileges granted herein shall be deemed to be cumulative and the exercise of any one or more shall neither be deemed to constitute an election of remedies, nor shall it preclude the party exercising the same from exercising such other additional rights, remedies or privileges.
- 7. **Severability**. Invalidation of any one of these covenants by judgment of Court shall not affect any of the other provisions of this Covenant, which shall remain in full force and effect.
- **8. Recording.** This Covenant shall be filed of record in the public records of Miami-Dade County, Florida at the cost of the Owner following the full approval of the Application and expiration of any appeal period. This Covenant shall become effective immediately upon recordation. Notwithstanding the previous sentence, if any appeal is filed, and the disposition of such appeal results in the denial of the Application, in its entirety, then this Covenant shall be null and void and of no further effect. Upon the disposition of an appeal that results in the denial of the Application, in its entirety, and upon written request, the Directors of the Planning and Zoning Departments, or their designees or successors, shall forthwith execute a written instrument, in recordable form, acknowledging that this Covenant is null and void and of no further effect, subject to the City Attorney, or successor or designee, as to legal form.
- **9.** No Vested Rights. Nothing in this covenant shall be construed to create any vested rights whatsoever to the Owner, its successors and assigns.

Signed, witnessed, executed and acknowle 2022.	edged this day of,
Witnesses	Casa Neo's Partners, LLC, a Florida
Signature	limited liability company By:
Name	Name:
Signature	Address: 601 Brickell Key Drive Suite 101 Miami, FL 33131
Name	(Walli, 12 33131
STATE OF FLORIDA))SS COUNTY OF MIAMI-DADE)	
or online notarization this, of Casa Ne	ed before me by means of \square physical presence day of, 2022, by o's Partners, LLC, a Florida limited liability me or \square has produced as
(SEAL)	
	NOTARY SIGNATURE Print, type, or stamp of Notary Notary Public, State of Florida My. Commission expires:

APPROVED:
By: Daniel Goldberg, Director of Zoning
By:, Director of Planning
APPROVED AS TO LEGAL FORM AND CORRECTNESS:
By: Victoria Mendez, City Attorney



200 S. Biscayne Boulevard Suite 300, Miami, FL 33131

www.brzoninglaw.com

305.377.6235 office 305.377.6222 fax bfernandez@brzoninglaw.com

VIA ELECTRONIC MAIL

April 27, 2022

David R. Snow, Interim Director City of Miami Department of Planning 444 SW 2nd Avenue, 3rd Floor Miami, FL 33130


Re: Casa Neo's Miami – Warrant for Outdoor Seating for the <u>Property Located at 40 SW North River Drive, Miami, Florida</u>

Dear Mr. Snow:

This law firm represents Casa Neo's Miami, LLC, in relation to the referenced property. The property is more specifically described by Miami-Dade Property Appraiser folio 01-4137-036-0080 (The "Property"). This letter shall serve as the Applicant's letter of intent in support of an application for a warrant to allow outdoor dining in conjunction with three (3) proposed restaurants on the Property pursuant to Article 6.3.2 of the Miami 21 Code.

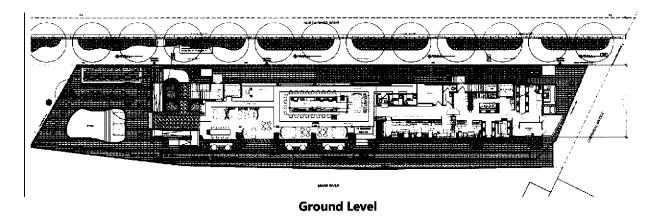
<u>Property.</u> The Property is a long and narrow site approximately 16,946 square feet or 0.38 Acres is size that is uniquely situated on the north side of the Miami River, on North River Drive, immediately abutting the First Street bridge and only a few yards from the Flagler Street Bridge. The Property is presently developed with a 3-story building that is permitted and is partially constructed. The building site plan, elevations and context photos is provided in the Drawings Folder.

Zoning. The Property is located in Miami's Downtown area and is zoned T6-8-0 which allows outdoor seating by Warrant.

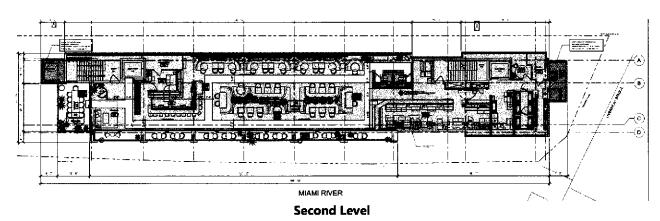


Outdoor dining. The Applicant intends to operate three (3) individual restaurants on the Property that will provide outdoor seating with scenic views of the Miami River, Downtown and Brickell. Each of the three restaurants is anticipated to offer cuisine based on a different region of the Mediterranean Sea. One restaurant will be located on each level of the building and each level will provide outdoor dining and seating as described on the floor plans prepared by G3 AEC, signed and sealed on 04/26/2022, and consisting of three (3) pages.

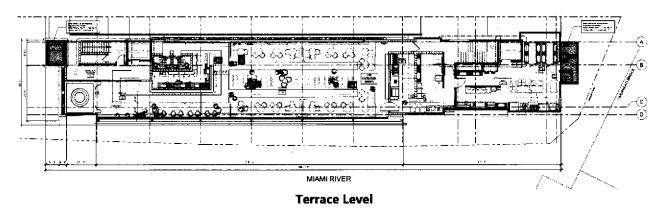
The ground level restaurant will accommodate up to one hundred forty-eight (148) seats and twenty-nine (29) tables. Seventy-five (75) of the ground level seats will be located indoors and seventy-three (73) seats will be outdoors as described on the Ground Level Floor Plan, (Sheet A–01).



The second level restaurant will provide a total of thirty-two (32) outdoor seats and up to eleven (11) tables located in the balcony areas, as described in the Level 02 Floor Plan (Sheet A-02).



Finally, the terrace level restaurant will accommodate a total of one hundred sixteen (116) seats with twenty-seven (27) tables as described on the Terrace Level Floor Plan, (Sheet A– 03).



Operation. The Applicant will ensure that the outdoor dining is conducted in a manner that is respectful and compatible with the neighboring properties. The outdoor dining areas will only be open for dining during the restaurants hours of operation, which will be from 10:00 AM to 2:00 AM. The Second Level of the building will include a small hotel and the restaurant on the Second Level will also offer breakfast from 7:00 AM to 11:00 AM. Each restaurant will offer wine and beer as well as a full bar service as part of dining experience. The outdoor seating areas will be used exclusively for outdoor dining, as weather permits.

The outdoor areas, on both the ground level and the terrace level will be lined along most of SW North River Drive with plants and landscaping that will serve to buffer the patron area from the street and adjacent buildings. There will also be a wall along portions of the River Drive frontage.



View from the River



View from River Drive

Access to the River. The Applicant is providing full access to the Miami River as is presently required by Miami 21. Recently, the Applicant presented the outdoor seating plan to the Miami River Commission Greenway Subcommittee together with a draft covenant that requires public access (See Exhibit A). The covenant provides that, "the Owner shall construct a publicly accessible Riverwalk in accordance with the Miami River Greenway Action Plan and Miami 21 Code Waterfront Standards."

The Applicant's proposed plan also includes improvements to the Miami Riverwalk area in order to make the existing area more walkable. For instance, there is presently a small stairway that is unnecessary for the project that the Applicant is removing in order to allow a more unimpeded flow of pedestrian access along the Riverwalk.



Small Stairway to be Removed

<u>Parking.</u> The Applicant will provide a valet service from the Property for patrons that arrive by car and require parking. The valet operator will be utilizing the on-street parking spaces on SW North River Drive across from the Property for the valet and will park the cars in the nearby Public Parking Lot No. 14 and Lot No. 32 located approximately one (1) block away from the Property. These lots will provide up to one hundred (100) parking spaces for the restaurants.


<u>Analysis.</u> The ability for patrons to dine outdoors along the River is fundamental to the Applicant's restaurant business plan. The Applicant intends to provide an outdoor dining experience along the River similar to those that can be found along the Delaware River in Philadelphia and the Chicago River in Chicago.

Approval of the outdoor dining warrant is also appropriate for the Property as the request meets the applicable Warrant review criteria described in Article 7.1.2.4 (d). The proposed outdoor dining is consistent with the intent the guiding principles of Miami 21 as the restaurants will encourage pedestrian activity along the Miami Riverfront and provide further improvement to the built environment. Allowing patrons to access outdoor seating for dining purposes will also allow them to more fully appreciate the natural resources associated with the Miami River.

The design of the building on the Property is particularly well suited to provide outdoor dining and outdoor seating in a manner that is consistent with the architecture and trend of

development along this burgeoning area of the river. Although the building is narrow, a large segment of the ground level along the river frontage opens to the river and allows patrons to take in spectacular views of the river as well as the new Flagler Street Bridge abutting the Property and the First Street Bridge to the west. A new City park is also to be developed across the River from the Property which will further enhance the view for patrons of the restaurants as well as the pedestrians enjoying the public Riverwalk.

The terrace level seating areas will provide similar views to the river and patrons will be protected from the elements by a retractable roof system.



Flagler Bridge and New Park Area



First Street Bridge

For all of the foregoing reasons we respectfully request your favorable review and approval of the warrant for the outdoor seating.

Thank you.

Sincerely,

Ben Fernandez

BF/bl Enclosures



Miami River Commission Public Meeting

May 2, 2022 - Noon

Miami-Dade Library, 101 W Flagler ST

Name	Organization	Telephone	Email
GUILLAUME VIDALLI		860 713 8516	GUILLAUME &
Ben Fernandez	BRFL+T	305374-5300	RIVIERA DINING GROUP. COM
			Blander & Bring
lourdes Isalgu	e self bordes is a	elque e ama	ilvem
Ogio Black	Sh SHER MARI	w 786 258	CRIN @ STHYSMAN COM
Osem RAVELO	Morano Dans f	150 x 20x 2015	new arthur
Donald Lutter	Mrana Case for	305.495.9213	mono.com
h. , p ,	Mani River Marine gra	P 35637.70	anyov, con
,	CITY OF MIAMI PARKS	markbal	les Chiamiriner marinegrosp. org
CHINIS EVANS		305-416-1300	CEVANS @ MIAM I GOV.

Miami River Commission Public Meeting

May 2, 2022 - Noon

Miami-Dade Library, 101 W Flagler ST

Name	Organization	Telephone	Email
NEAL SCHAPERS	Miomi DDA	305-3746656	schafersomiomldda
	INTIHEAN MARIA	UE 305-606-350	
BENEF BROOK		305-788 6711	bRUCE 402@bollest
Nany Jackson	MRMZ BLLDS	305-213-0119	nancy jacken C minidolegov
PATRICIA HARRIS	MRC	305-262-3763	PATTYKAKE GMAIL COM
PHIL EXERINGADM	MOC/MORINE COUNCIL	365 981-9096	ptemsdd o hormail.com
Jim Murkey	MDC-OOR/Mayor	786-719-9155	Miamidade, gov.
	On Tutch of Infl	(791) 201 011 0	Miaundande, gov.
Kin M. Martin	One sutelays fort! Nex! ty	(786) 251-5168	kimmres Hor @ hotmanl. com
	1		hotman l. con

Miami River Commission Public Meeting

May 2, 2022 - Noon

Miami-Dade Library, 101 W Flagler ST

Name	Organization	Telephone	Email
Jon Kimen	Mrc	305-992-4590	TKimen 3@aul.
Mike Simpsen	MRC	786-402-2964	mike islame
Megan Kelly	Mayor, City of Many	786 - 556 0 5	600 CSV183.14
Sandy O'Neil	GMCC	305 773.453	5 a gmail room
Brett Bibeau	MRC	305 6440544	
Horasin Stuart	· Anning	brettbibea.	u e miamirine commissionorg
Horacio Stuart	MRC	Horacie	o whsaguirre
			" COM

MIAMI RIVERBRIDGE

MIAMI RIVER COMMISSION MAY 10, 2022




ARQUITECTONICA

2900 OAK AVENUE MIAMI, FL 33133 305.372.1812 T 305.372.1175 F MIAMI RIVER COMMISSION MAY 10, 2022 MIAMI RIVERBRIDGE

 \bigwedge_{N}

0 15 30 60 Scale: 1" = 60'-0

GROUND LEVEL



MIAMI RIVER COMMISSION MAY 10, 2022

MIAMI RIVERBRIDGE



ARQUITECTONICA

2900 OAK AVENUE MIAMI, FL 33133 305.372.1812 T 305.372.1175 F MIAMI RIVER COMMISSION MAY 10, 2022 MIAMI RIVERBRIDGE



MIAMI RIVER COMMISSION MAY 10, 2022

MIAMI RIVERBRIDGE



MIAMI RIVER COMMISSION MAY 10, 2022

MIAMI RIVERBRIDGE



MIAMI RIVER COMMISSION MAY 10, 2022

MIAMI RIVERBRIDGE

Miami River Commission's Urban Infill and Greenways Subcommittee May 10, 2022

Miami River Commission's (MRC) Urban Infill and Greenways Subcommittee Chairman Jim Murley convened a public meeting on May 10, 2022, 9:30 AM, Lummus Park Community Center, 360 NW 3 ST. The sign in sheet is attached.

I) Presentation Regarding Proposed Development at 400 SE 2 Ave

Ms. Iris Escarra, Greenberg Traurig, distributed and presented Arquitectonica plans and the attached letter of intent for a proposed riverfront development at 400 SE 2 Ave, on behalf of attendees Allen Matis, Phil Keb, Joe Bangerjee and Aaron Green, HRM / Gencom. The subject location is currently the Hyatt Hotel and James L Knight Convention Center, and the land is owned by the City of Miami, immediately adjacent to the "Riverwalk" Metro-Mover station. The applicants are seeking the Miami River Commission's advisory recommendation on the following upcoming City Commission agenda item, should the City of Miami place this site on the ballot for a public referendum to extend the current lease and generally allow for the presented development? Then, further in the future, if the City Commission votes to place this question on the ballot, and if the public votes to approve, then the applicants would create more detailed plans and present them at that time to the MRC.

Ms. Escarra and the letter of intent stated the proposal is consistent with the current zoning, land use, zoning, and the public Riverwalk will comply with the code requirements of Section 3.11, Appendix B, and the Baywalk Riverwalk Design Standards and Guidelines. The Hyatt currently has 612 hotel rooms, and the proposal is for 615 hotel rooms, plus an additional 1,500 residential unit, and 190,000 square feet of meeting space. Ms Escarra stated the applicants were willing to fund improvements to the existing public Riverwalk beneath the Brickell Bridge, and the proposed public Riverwalk will connect with existing public Riverwalks to the east, west, and north. Ms Escarra stated they would like to keep the Poseidon Ferry which picks up and drops off passengers at this location for service to and from Miami Beach.

MRC Managing Director Brett Bibeau suggested the following revisions to the Letter of Intent:

- Pg 2, 1st paragraph, last sentence delete "but dead ends at the SE 2 Ave / Brickell Ave bridge" and insert the word "and"
- Pg 2, "2" replace "Miami River Greenway Regulatory Design Standards" with "Baywalk Riverwalk Design Standards and Guidelines"

The presenters stated they will submit the updated letter of intent, with the aforementioned recommended revisions, in advance of the MRC's June 6 Public Meeting, noon, Downtown Library Auditorium, 101 W Flagler.

- 2 -

Miami River Commission (MRC) Urban Infill and Greenways Subcommittee Chairman Jim Murley suggested that during the full MRC's June 6 public meeting, (noon 101 W Flagler) the MRC should respectfully recommend that the City Commission send the City owned 400 SE 2 Ave to a public referendum to extend the current Hyatt lease and allow development of the presented "Miami Riverbridge" mixed-use development featuring the public Riverwalk, while utilizing the project's Parks Impact Fee as a potential funding source to reimburse the expedited improvements and reopening of the nearby FT Dallas Park, along with restoring its historically designated Flagler Workers House.

The public meeting adjourned.

Miami River Commission's Urban Infill & Greenways Public Meeting

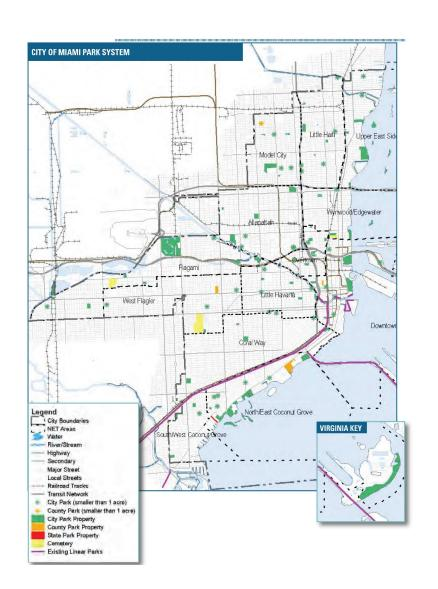
May 10, 2022 – 9:30 AM

Lummus Park Community Center, 360 NW 3 ST

Name	Organization	Telephone	
Phil Keh	DHRM OWN	1 40d/229-79	24 phelogencomgificam
MEGANKELLY	OFFICE OF	111 0E7 V	negankelly 0650
Allen Motis	MAYOR SI HAMOWN		(lene matisassociates
JOE BANKRIKE	HEN OWNER	646.491.	BAN1967CLMWL.Com
AARON Grace	Hory " -	305-962-	
Audrey Flynn	Arquitectonica	203 257 202	9 aflynn®
Christine Pupp	Dade berrage two	1 305-910-3991	arquitationica.
Brett sibeau	MRC	3086440549	Chico dade hentey trat.
Ben Hutchens	ARQUITEOUNICAGE	is hatthibeau 6	mianiriver
Leonardo Rodriguez		bhutchens@ arm	Hectonicacus
Carlos Diaz	Greenbagilavig	305-579-05	102 diazobattan/con
Iris Escama	G reenberg Traves	9 305-579-07	37 escarrai DegHan Cong
Horaéio Stuart Ac	wirre	30541358	



MIAMI



Purpose

- Assess existing conditions of parks and recreation system, programs, services, staffing, and funding.
- Identify parks and recreation trends, needs, and priorities.
- Provide strategic and resilient recommendations for the improvement and provision of facilities, programs, services, park land acquisition, and development.
- Meet requirements for the Commission of Accreditation of Parks and Recreation Agencies (CAPRA)

Our Approach

1 Context Analyses

Needs +
Priorities
Assessment

Range Vision

Implementation Strategy

5 Final Plan + Adoption

- ProjectCoordination
- Planning Context
- Demographic Context
- Park System Context
- Context Summary Document

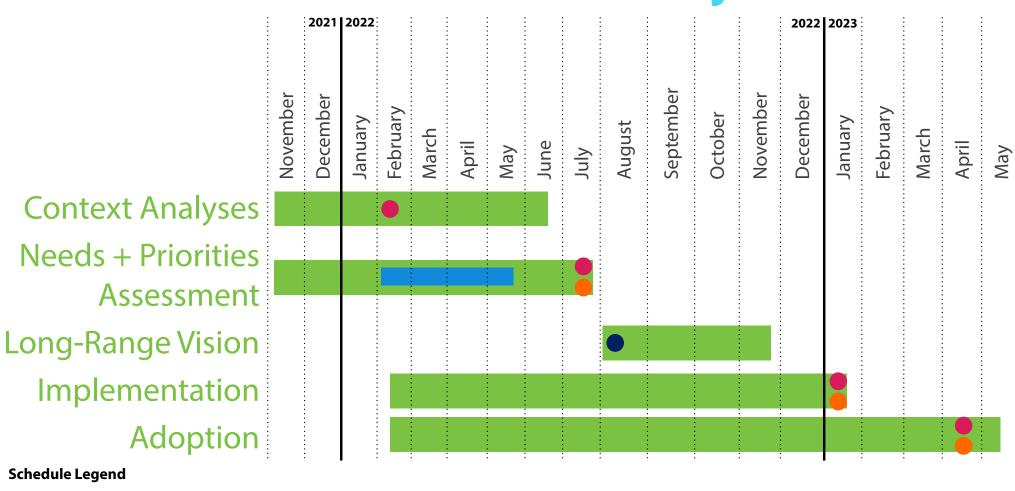
- Qualitative Analysis
- Quantitative Analysis
- Anecdotal Analysis
- Needs + PrioritiesSummaryDocument

- Long-RangeVisionWorkshop
- Capital + O&M Costs
- Parks and Recreation Vision Summary Document

- Funding Alternatives
- Prioritization
- ImplementationStrategySummaryDocument
- Draft Final Master Plan
- Final Master Plan

Project Schedule

Visioning Workshop



Commission Presentation


Steering Committee Meeting

Task

Public Engagement



Based on what you know, see, and hear about your community, what do you believe are the top priority parks and recreation needs?



Thinking more broadly about your community and constituents, what do you believe are the top priority social, economic, and environmental needs of the community?



What are your top 3 parks and recreation and broader city priorities?



How can this plan help your organization?

Project Contact Information

Barbara Hernandez (BaHernandez@miamigov.com)

City of Miami Parks and Recreation Department Director

Denisse Medina (DeMedina@miamigov.com)

City of Miami Parks and Recreation Department Project Manager

Cristobal Betancourt, PLA, AICP (Cbetancourt@chenmoore.com)

Chen Moore & Associates – Project Manager

Carlos Perez, PLA (CPerez@perezpd.com)

Perez Planning + Design – Project Lead

Neelay Bhatt (Neelay.Bhatt@prosconsulting.com)

PROS Consulting – Programming, Operations, Management